Route to Roof



Route to Roof



Route to Roof A service that brings together information into one place about all of the services that are available

to support someone experiencing homlessness.

The problem this solves

Currently it can be hard to find out what services are available to offer support, what their support might look like, what their eligibility criteria is and how best to contact them.

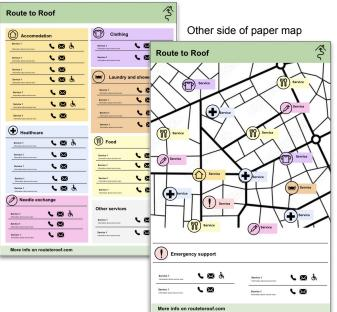
How it works

Route to Roof brings all service information into one place in a structured way, people can view this information in a list or map format and can filter the services based on needs. The information is keep up to date by service providers being able to log in and update a template of their information every few months.

Question:

What are the key features this must include?

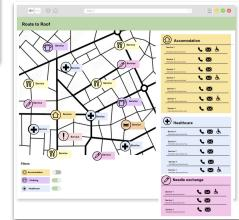
One side of paper map



Information about a service you can see on paper map



Online version, that can be filtered

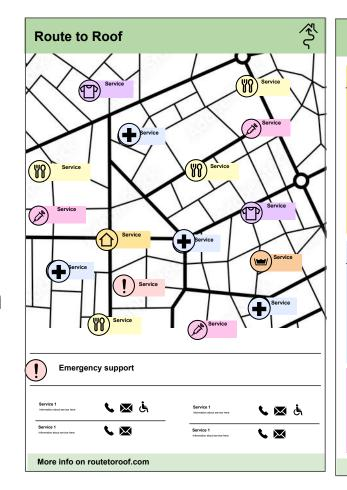


The paper map

The paper map will need to be carefully designed so that it includes the key services without being overwhelming.

Question: What services should be prioritised to go on the paper map?





Route to Roof	<u>بر</u>
	Clothing
Service 1 Internation about service here	Service 1 to Service have
Service 1	Service 1 Knowskost service here
Service 1	Laundry and showers
Service 1 Service here	
Service 1 Service here	Service 1 Service here
Service 1 📞 🐹 🔥	Service 1 Service here
Service 1 Service here	Service 1 Service here
Healthcare	Service 1 Service State
Service 1 Service here	Food
Service 1 Kervice here	Service 1 Lefternation about service here
Service 1 Information about services here	Service 1 Service here Service here
Service 1 Information about service here	Service 1
Service 1 Information about service here	Service 1 Service here
Needle exchange	0//
Service 1 Internation about service here	Other services
Service 1 Service here	Service 1 Information about service here
Service 1 International data service here	Service 1 Service here
More info on routetoroof.com	

The online map will enable people to filter services based on need

People can filter services based on the type of service they are looking for and if they are accessible.

Question: What should the filter categories be?





The online map will give people access to detailed information about a service

There could be an easy to use template that service providers are asked to fill out to ensure Route to Roof can provide people with all of the key information they need about a service.

Question:

What should be included in this template?

